# WASHINGTON COUNTY, OREGON

## **County Community Data Profile**

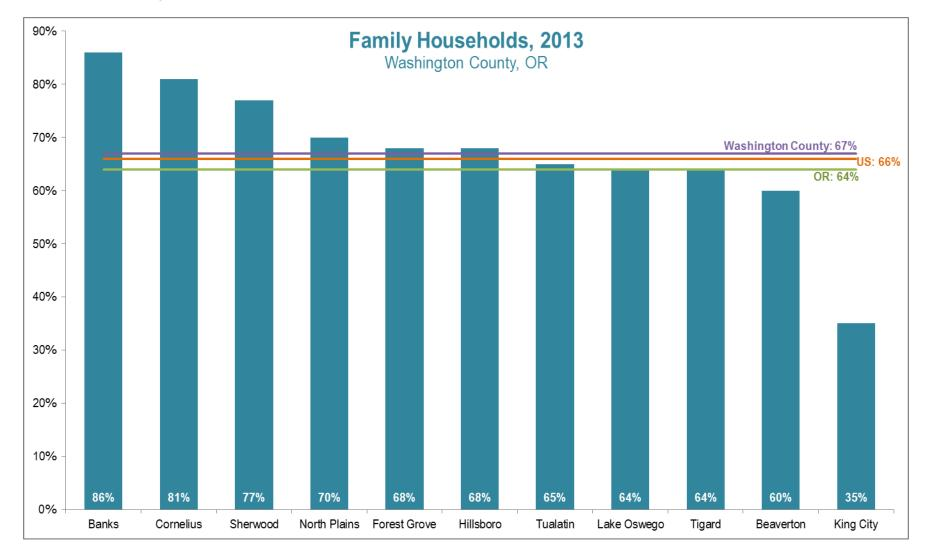
Vantage Point 2015: 12<sup>th</sup> District Community Indicators Project Federal Reserve Bank of San Francisco

Project Contact: Gabriella Chiarenza gabriella.chiarenza@sf.frb.org

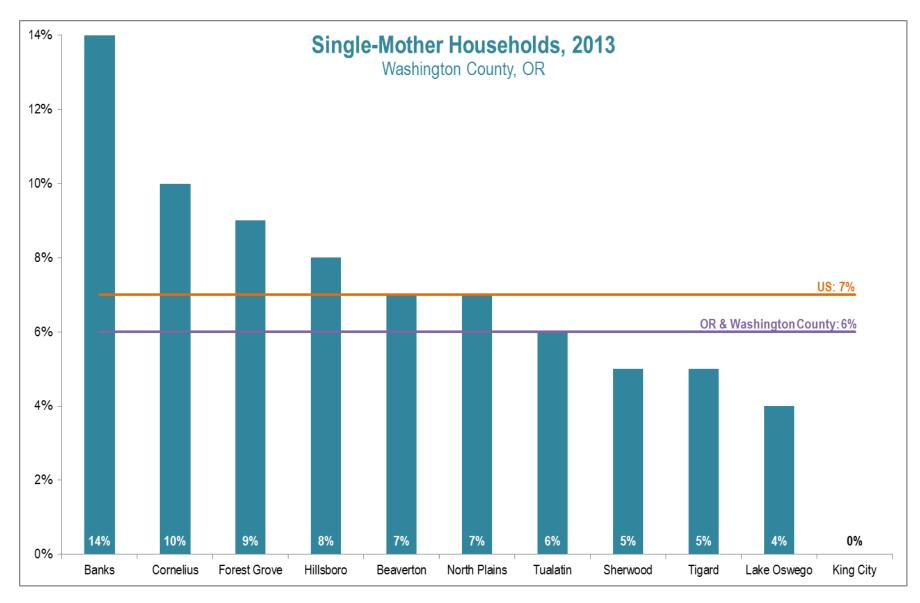
Includes data for Banks, Beaverton, Cornelius, Forest Grove, Hillsboro, King City, Lake Oswego, North Plains, Sherwood, Tigard, and Tualatin, with comparative data for the United States, Oregon, and Washington County



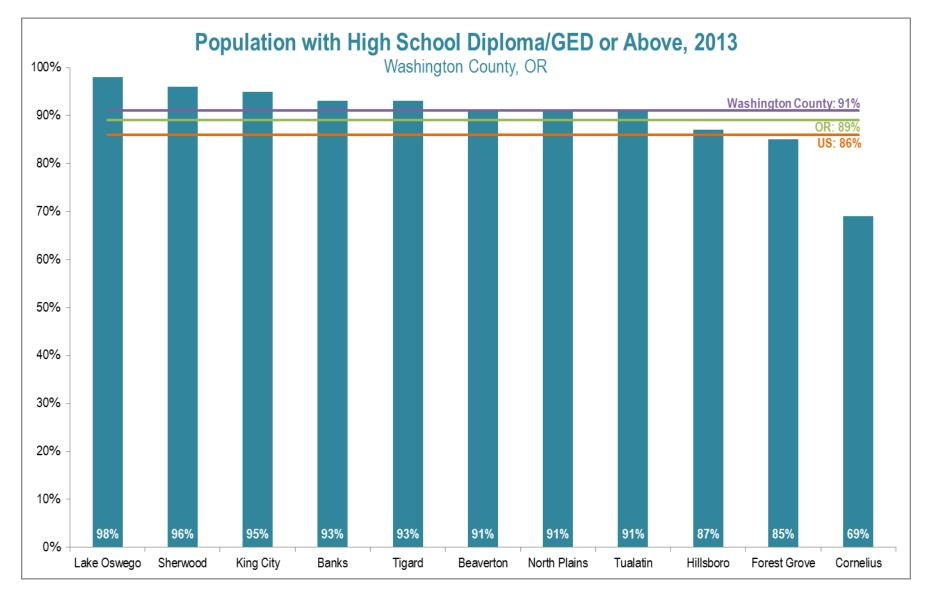
#### Social and Demographic Data



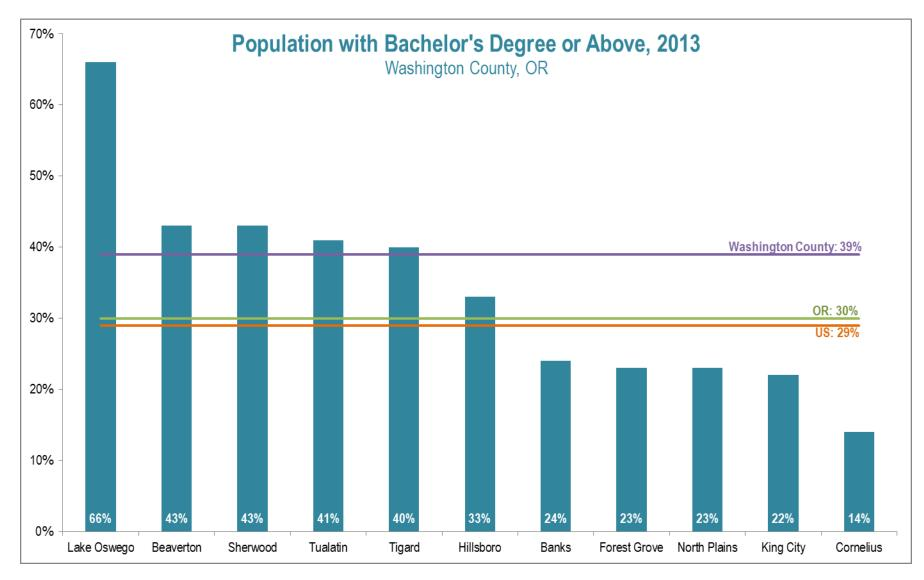
Source: American Community Survey (ACS) 09-13 (five year set), DP02, of total households (Note: family households include a householder and one or more people in the same household who are related to the householder by birth, marriage, or adoption.)



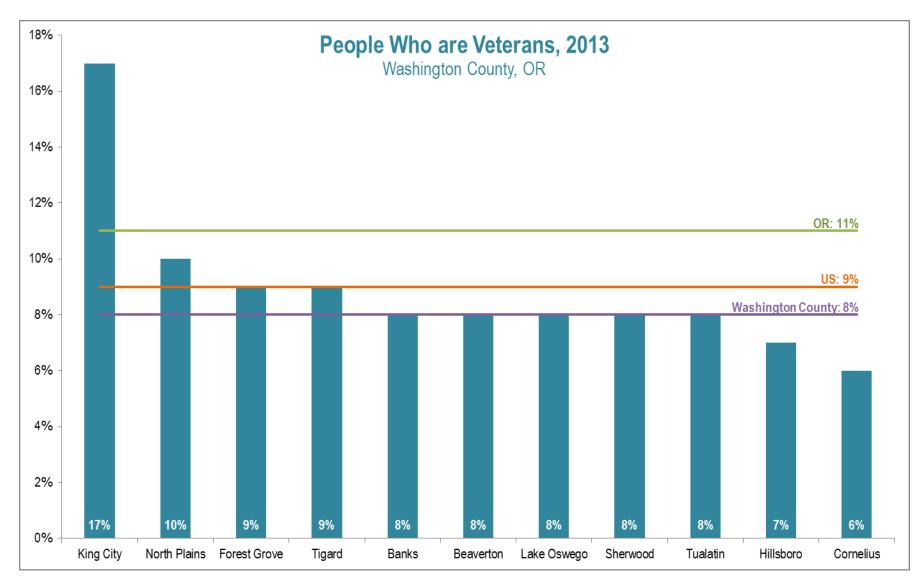
Source: ACS 09-13, DP02, of total family households



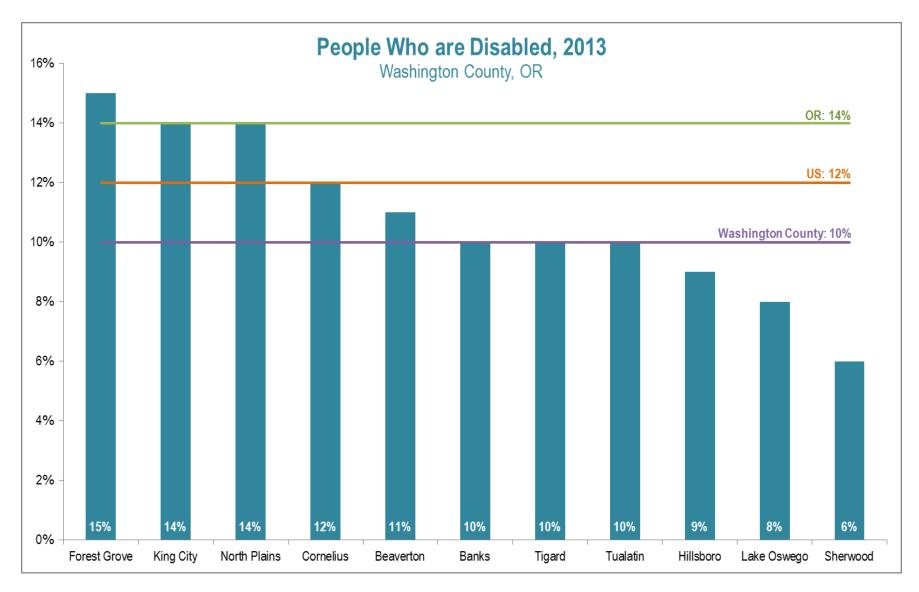
Source: ACS 09-13, DP02, of population 25 yrs and older



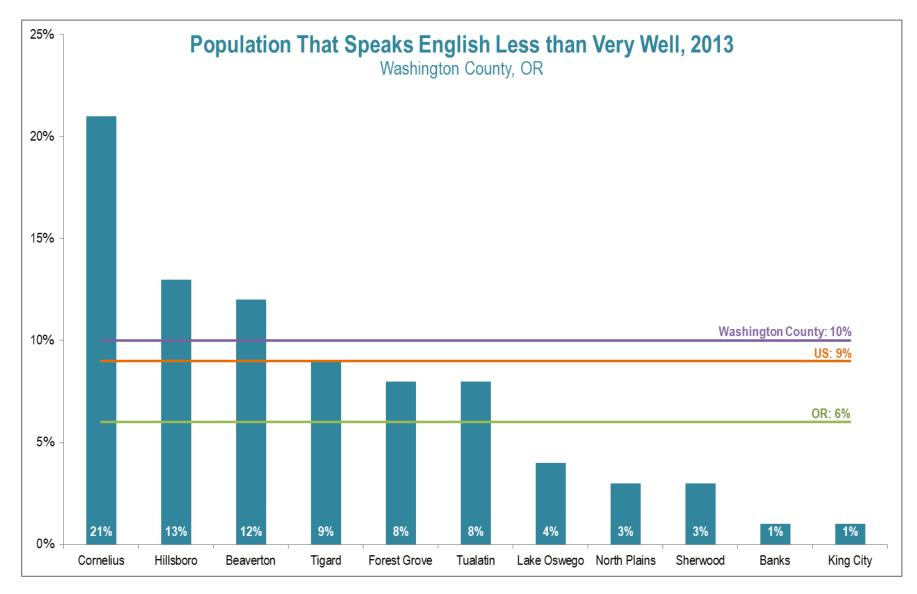
Source: ACS 09-13, DP02, of population 25 yrs and older



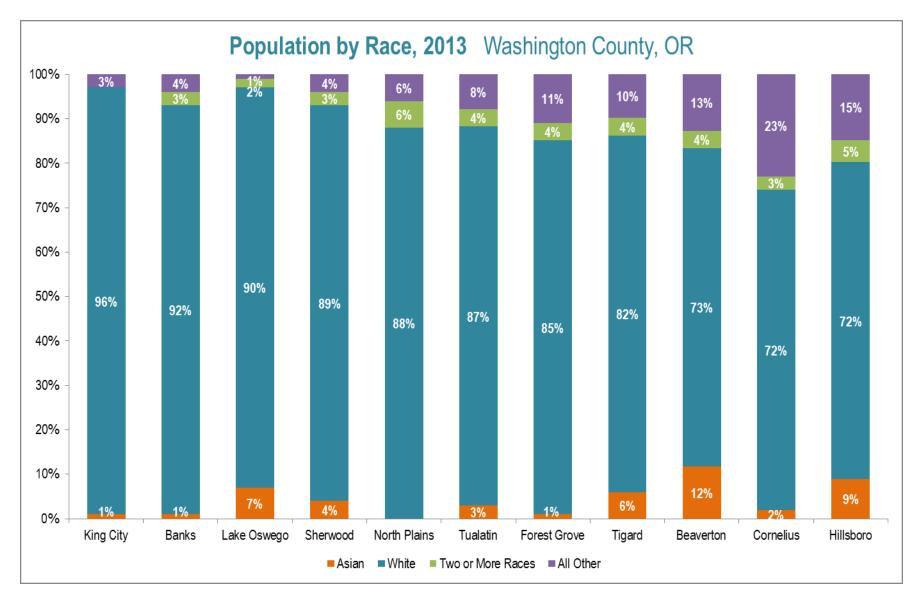
Source: ACS 09-13, DP02, of civilian population 18 yrs and older



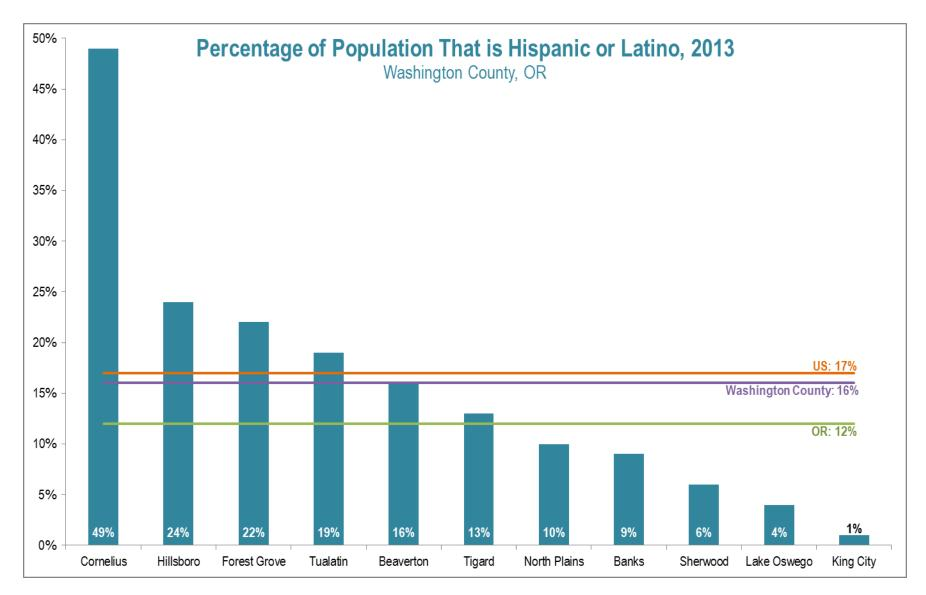
Source: ACS 09-13, DP02, of total civilian noninstitutionalized population



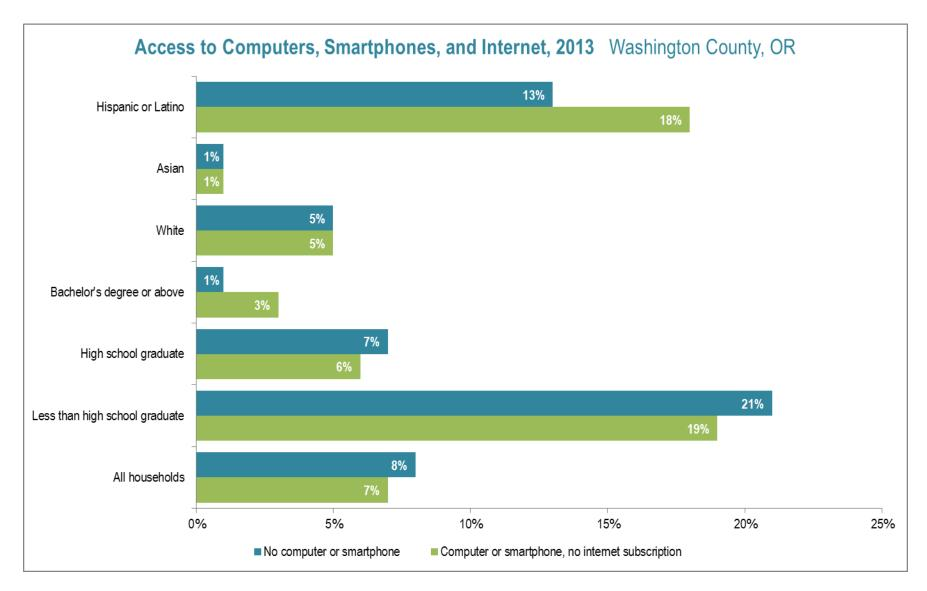
Source: ACS 09-13, DP02, of population 5 yrs and older



Source: ACS 09-13, B02001, of total population

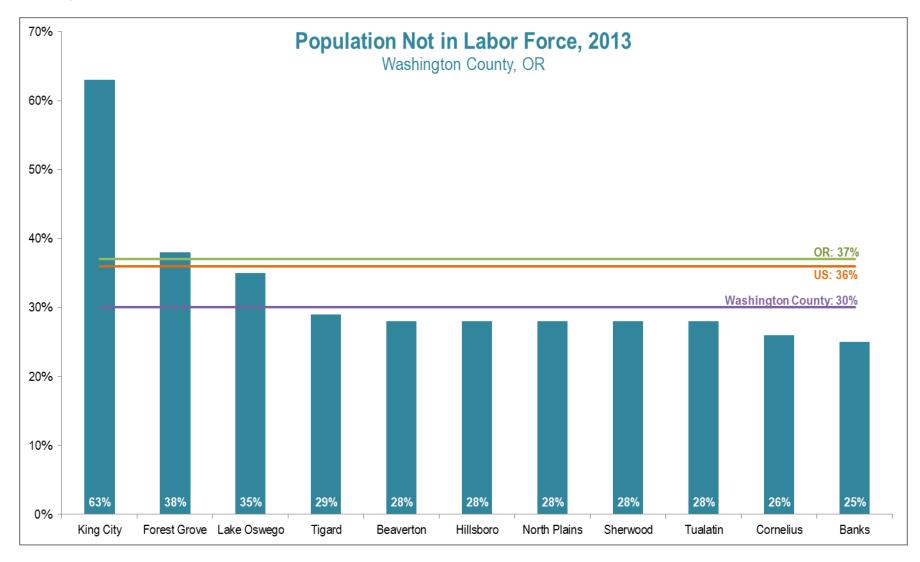


Source: ACS 09-13, B03003, of total population

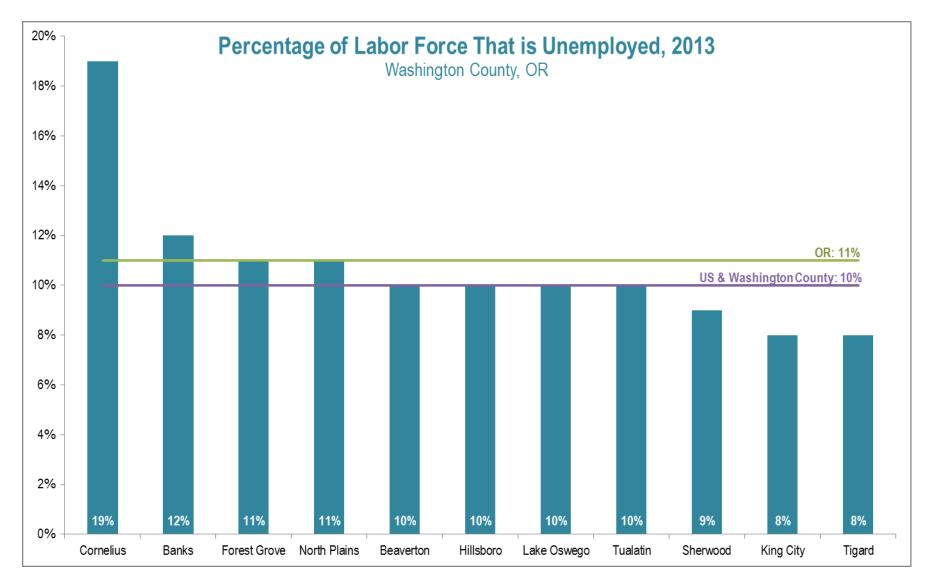


Source: ACS 2013 (one-year set), B28003, B28006, B28009, of total households / (for educational data of household population 25 yrs and over)

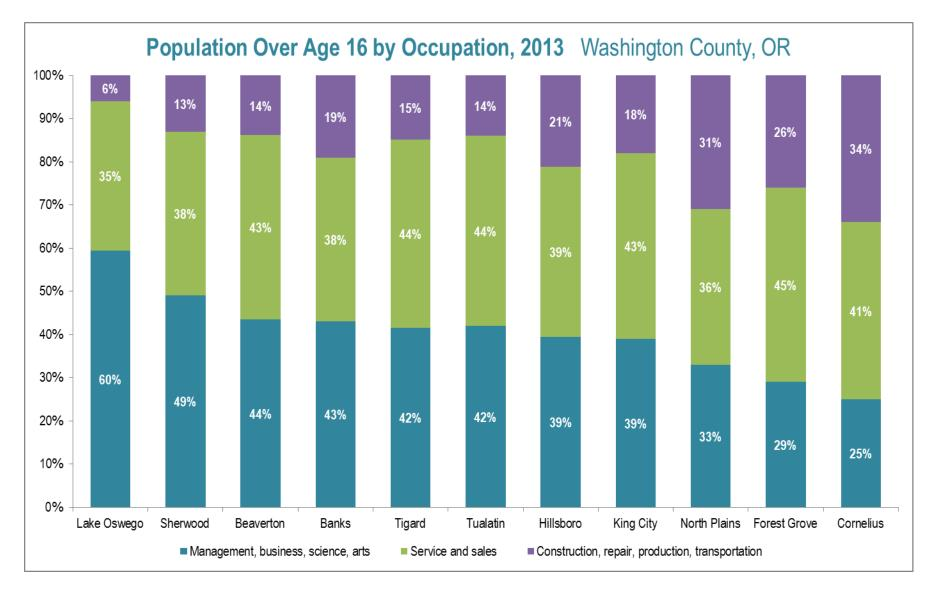
#### **Employment Data**



Source: ACS 09-13, DP03, of population 16 years and older

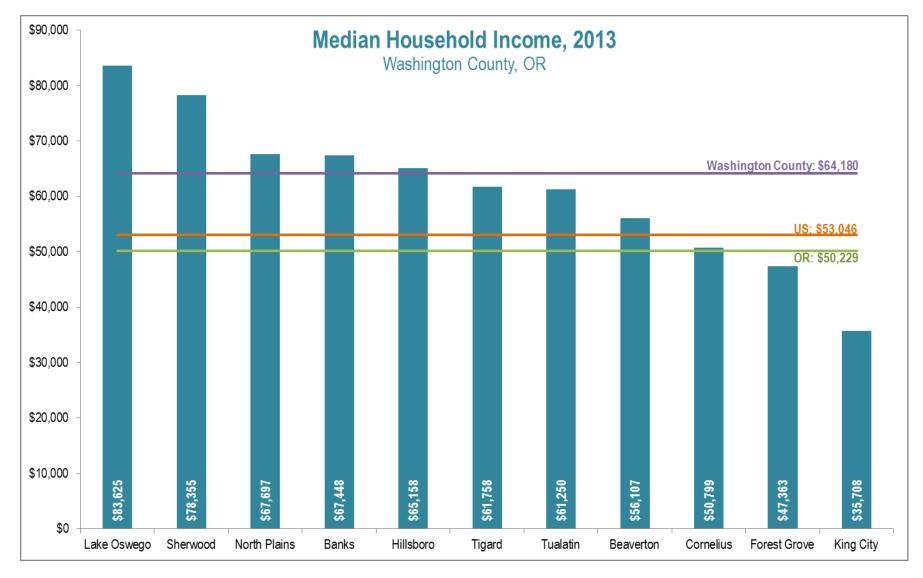


Source: ACS 09-13, DP03, of civilian labor force

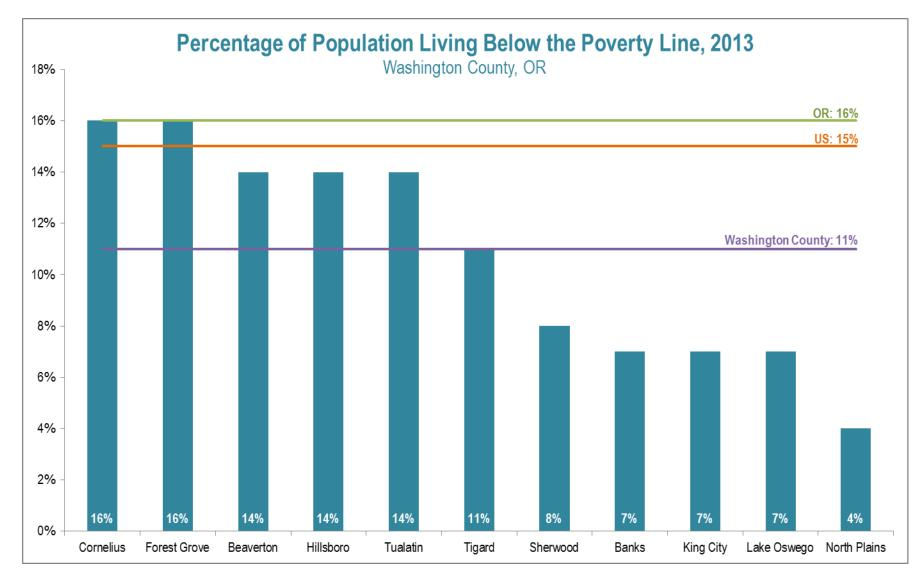


Source: ACS 09-13, DP03, of civilian employed pop 16 years and older

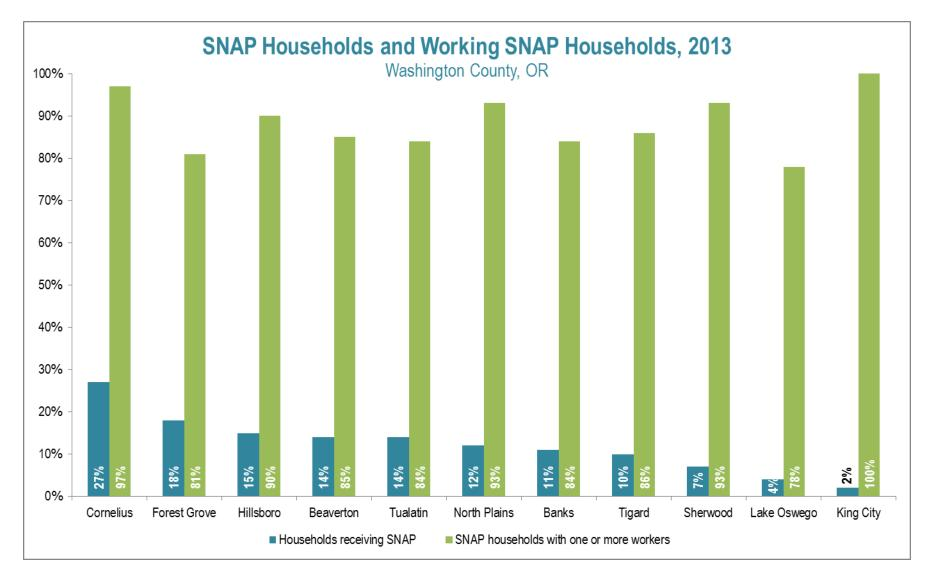
#### Financial Stability Data



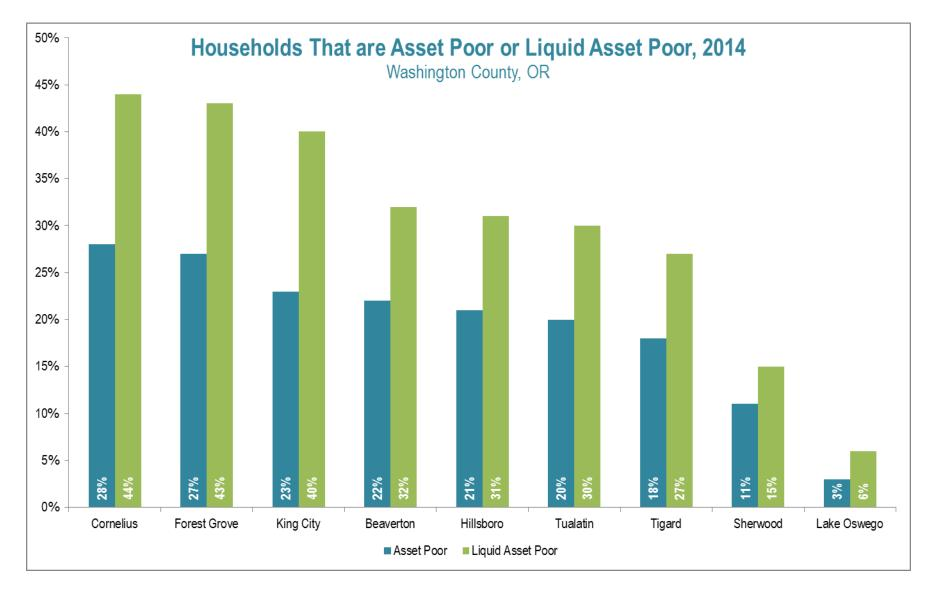
Source: ACS 09-13, DP03, of total households



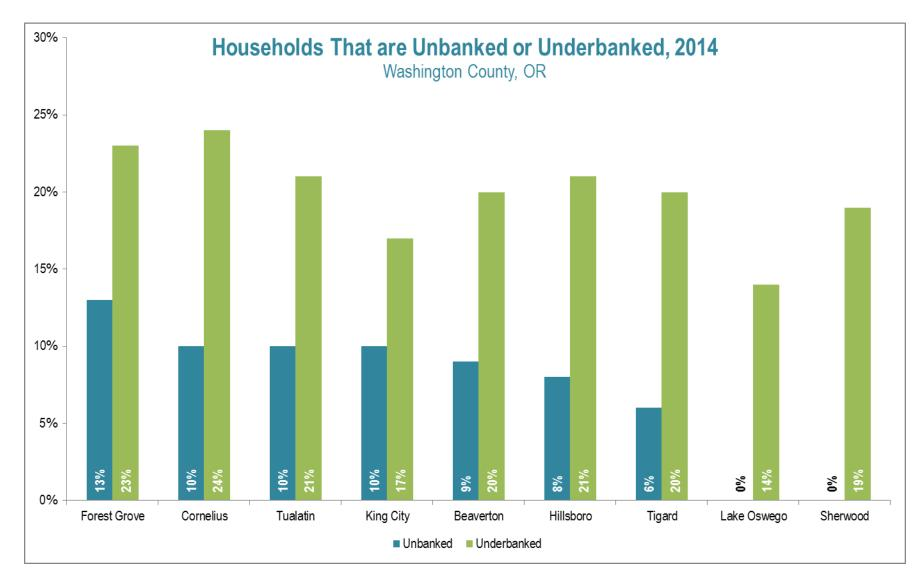
Source: ACS 09-13, DP03, of total population



Source: ACS 09-13, DP03, of total households and S2201, of all family households receiving SNAP (Note: SNAP is the Supplemental Nutrition Assistance Program, also known as food stamps)

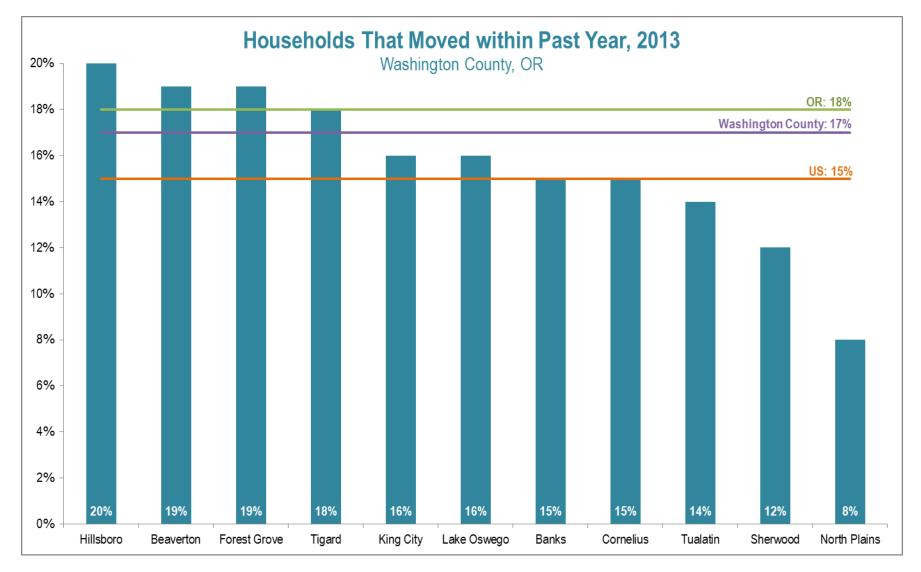


Source: CFED, Local Data Center Mapping Tool, 2014 (Note: asset poor households are those without sufficient net worth – total assets minus total liabilities – to subsist at the poverty level for three months in the absence of income; liquid asset poor households are those without sufficient liquid assets – money in bank accounts, stocks, mutual funds, and retirement accounts – to subsist at the poverty level for three months in the absence of income; liquid asset at the poverty level for three months.)

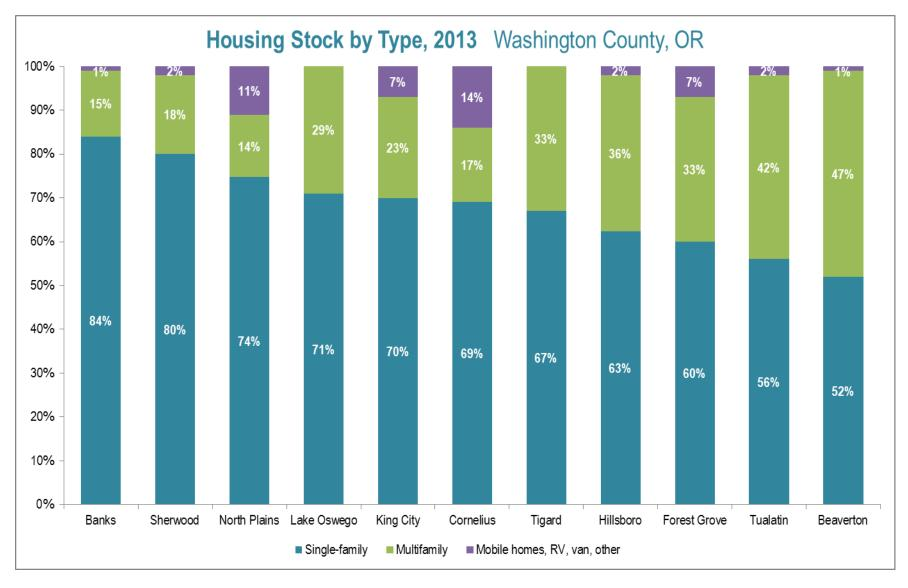


Source: CFED, Local Data Center Mapping Tool, 2014 (Note: unbanked households are those without a checking or savings account; and underbanked households are those that have a checking and/or savings account but also used alternative financial services in the past 12 months.)

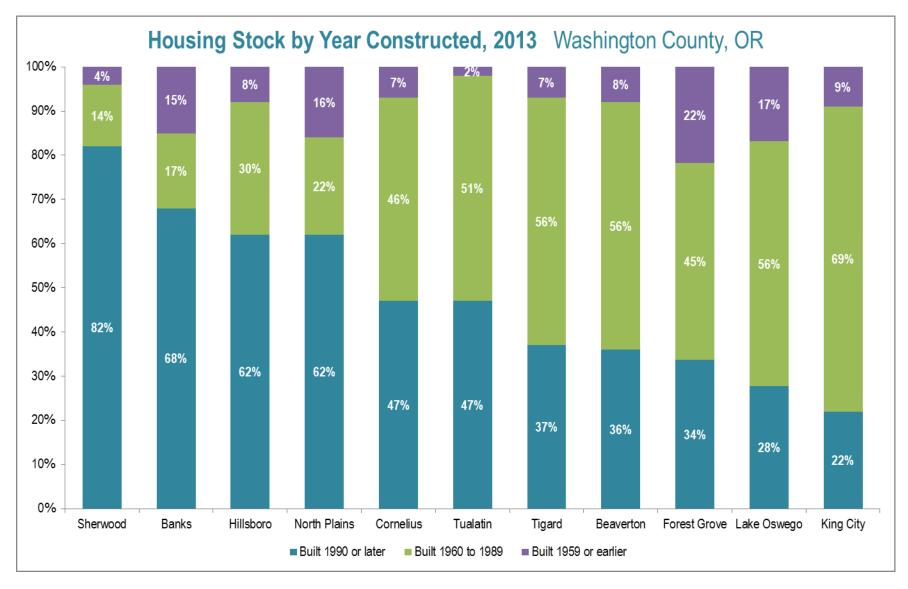
### Housing Data



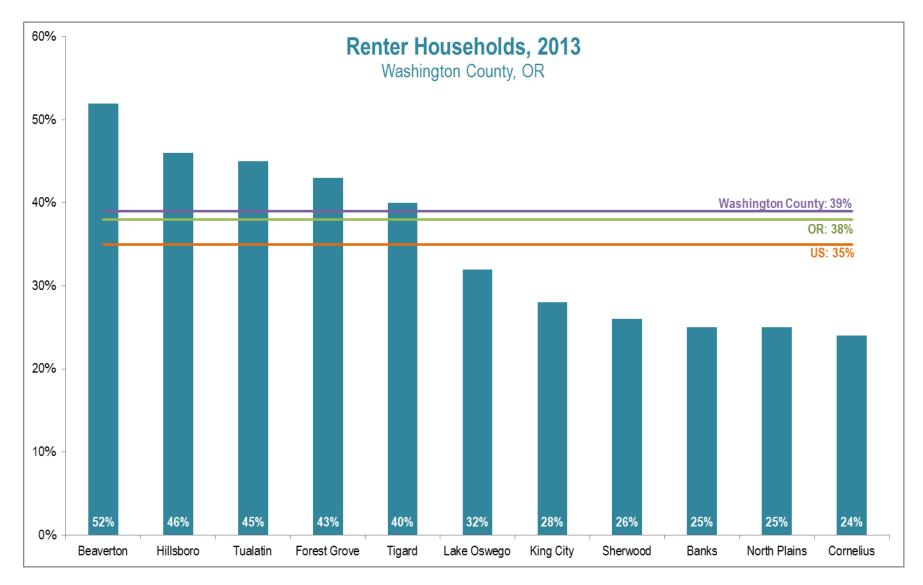
Source: ACS 09-13, DP02, of population 1 year and older



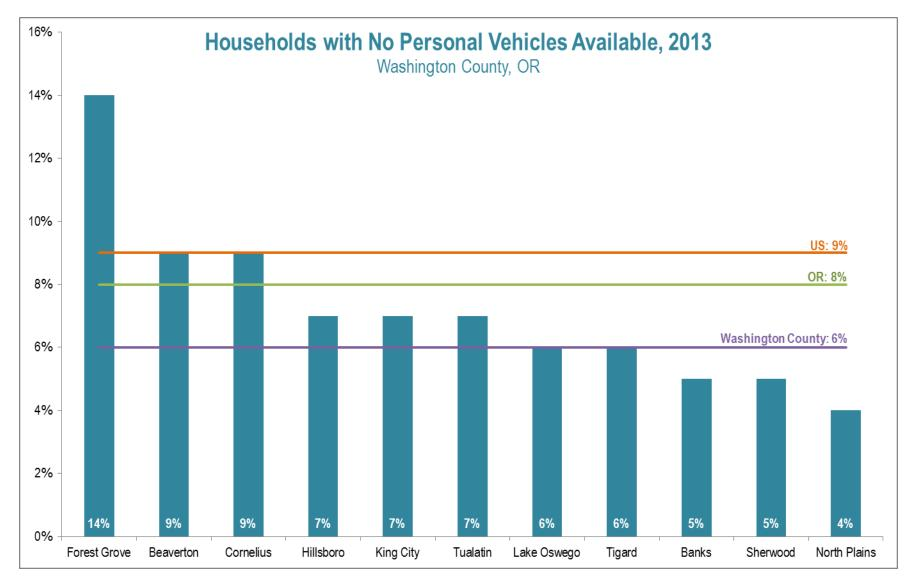
Source: ACS 09-13, DP04, of total housing units



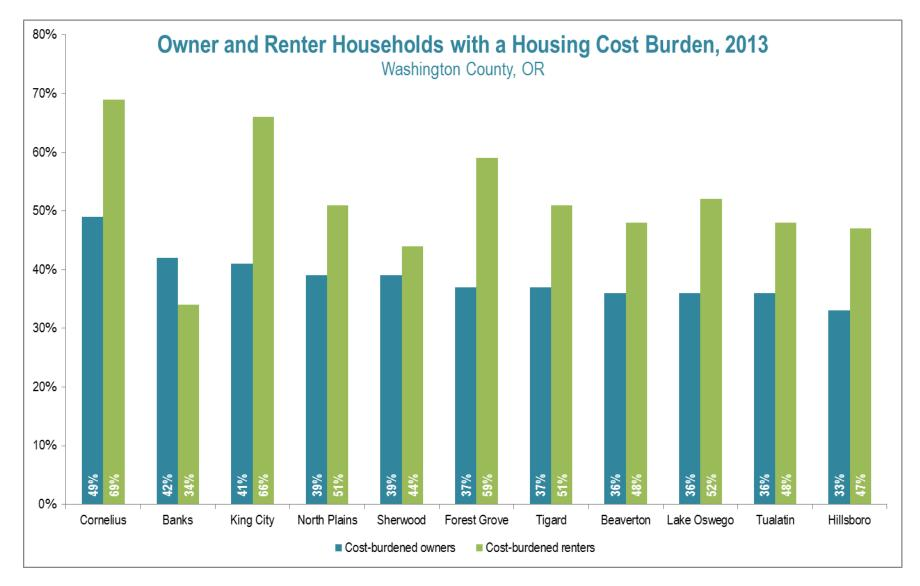
Source: ACS 09-13, DP04, of total housing units



Source: ACS 09-13, DP04, of occupied housing units



Source: ACS 09-13, DP04, of occupied housing units



Source: ACS 09-13, DP04, of owner- / renter-occupied households (Note: A household is considered to have a housing cost burden if it is paying 30 percent or more of its income on housing costs, including rent, utilities, mortgage payments, and insurance)

#### Subsidized Housing

	Oregon	Washington County
Number of subsidized units	50,546	3,816
Average monthly rent for subsidized units	\$305	\$317
Average household income for subsidized households	\$11,491	\$12,507
Households where wages are the major source of income	18%	18%
Households where welfare is the major source of income	11%	12%
Households where some other source is the major source of income	70%	69%
Average subsidized household income as percent of area median income	23%	22%
Average months on waiting list	26 months	29 months

Source: U.S. Department of Housing and Urban Development (HUD), A Picture of Subsidized Housing, 2013 (Note: subsidized units counted here include Public Housing, Housing Choice Vouchers, Moderate Rehabilitation, Section 8 New Construction/Substantial Rehabilitation, Section 236, LIHTC, and other federally-subsidized multifamily housing.)

#### Homeless Individuals

	United States	Oregon	Hillsboro/ Beaverton/ Washington County	Portland/ Gresham/ Multnomah County	Eugene/ Springfield/ Lane County	Medford/ Ashland/ Jackson County	Oregon Balance of State
Number of homeless individuals	578,424	12,164	537	3,927	1,767	625	4,122
- Who are in families	37%	34%	48%	21%	23%	20%	49%
<ul> <li>Who are unaccompanied minors</li> </ul>	8%	9%	8%	8%	10%	7%	10%
- Who are veterans	9%	11%	14%	10%	13%	39%	6%

Source: HUD, The 2014 Annual Homeless Assessment Report to Congress – Point in Time Estimates of Homelessness, 2014 (one-night count in January 2014)

### Health Data

	Washington County	Oregon	Top US Performers
Average self-reported poor mental health days per month	2.8	3.3	2.4
Percent of children born with low birthweight	6%	6%	6%
Percent of adults who smoke	12%	16%	14%
Percent of adults who are obese	25%	26%	25%
Percent of adults who regularly drink heavily or binge drink alcohol	15%	16%	10%
Proportion of driving deaths with alcohol involvement	29%	31%	14%
Births to teenagers within the past year per 1,000 females age 15-19	27	32	20
Ratio of population to primary care providers	1,112:1	1,115:1	1,051:1
Ratio of population to dentists	1,220:1	1,399:1	1,392:1
Ratio of population to mental health care providers	632:1	410:1	521:1
Percent of population potentially exposed to drinking water violations	7%	11%	0%
Percent of population with diabetes	7%	8%	
Percent of households experiencing food insecurity	13%	18%	
Homicide deaths per 100,000 population	2	3	

Source: Robert Wood Johnson Foundation (RWJ), County Health Rankings & Roadmaps, 2014